

Introducing a new airspace depiction

with Jeppesen Cycle 1106 and Software ver.2.21.210R

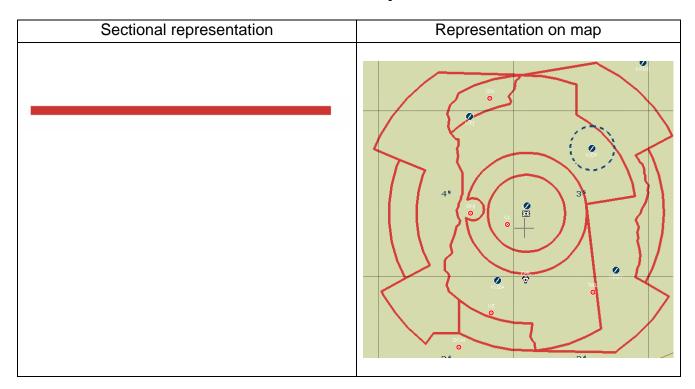
With Jeppesen Cycle 11.06 and Software ver. 2.21.210R it is possible to distinguish 16 types of controlled airspaces:

- 1. Class C Airspace
- 2. Military Air Traffic Zone (MATZ)
- 3. Terminal Control Area, ICAO Definition (TMA)
- 4. Terminal Radar Service Area (TRSA)
- Class B Airspace
- 6. Control Zone (CTR)
- Mode C Airspace
- 8. Airport Radar Service Area (ARSA)
- 9. Military Control Zone (MCTR or MCTZ)
- 10. Military Terminal Area (MTMA)
- 11. Control area (CTA)–ICAO designation
- 12. Terminal Control Area (TCA)
- 13. Class D Airspace
- 14. Class E Airspace
- 15. SATR (Special Air Traffic Rule)
- 16. ATZ, TIA and TIZ

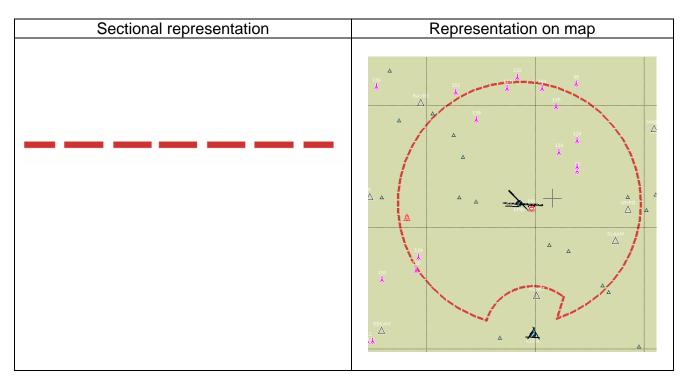


Controlled airspaces depiction Legenda

Class B Airspace

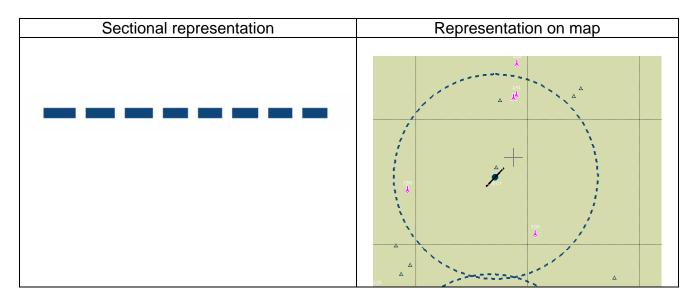


Class C Airspace

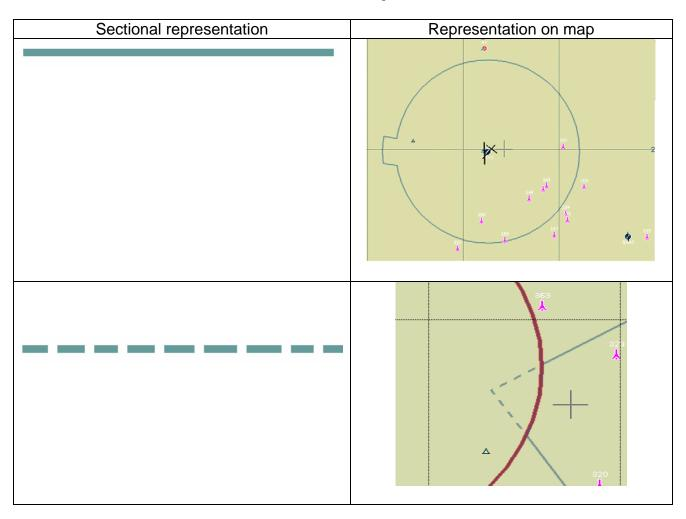




Class D Airspace

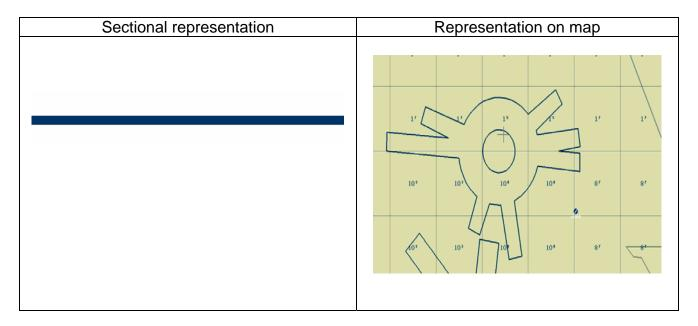


Class E Airspace

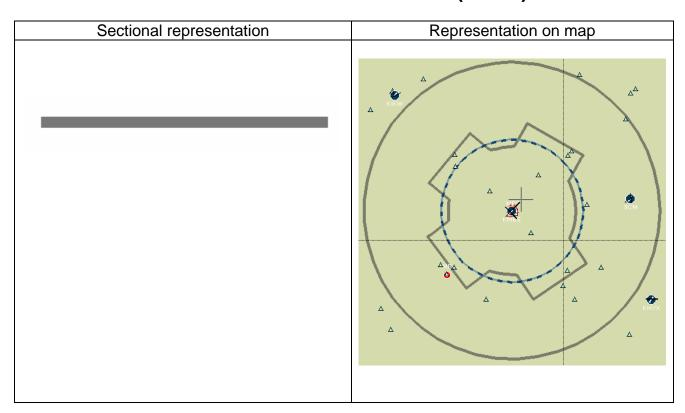




Terminal Control Area, ICAO Definition (TMA)

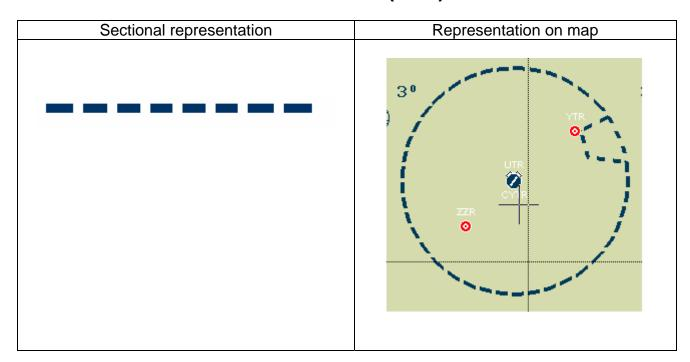


Terminal Radar Service Area (TRSA)

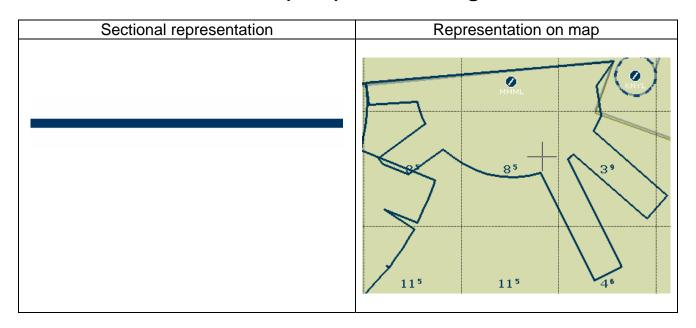




Control Zone (CTR)

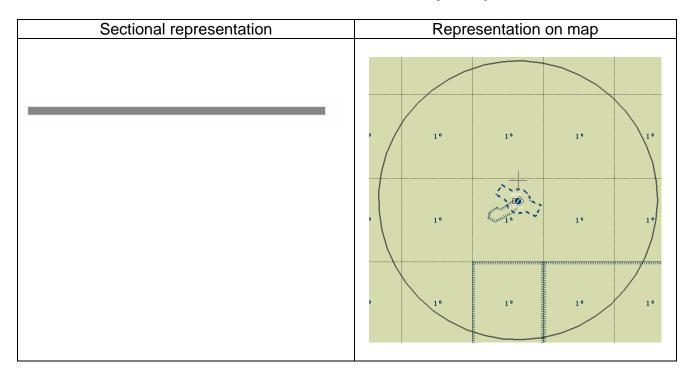


Control area (CTA) - ICAO designation

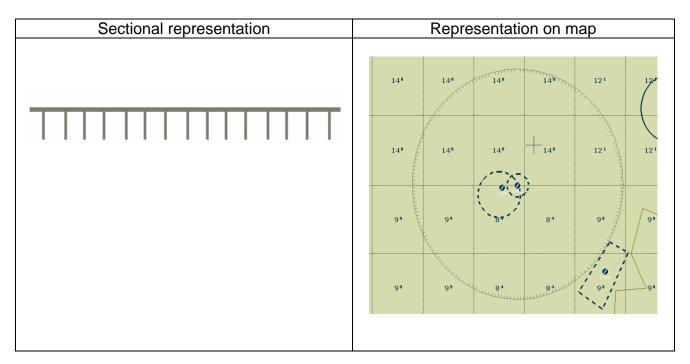




Terminal Control Area (TCA)

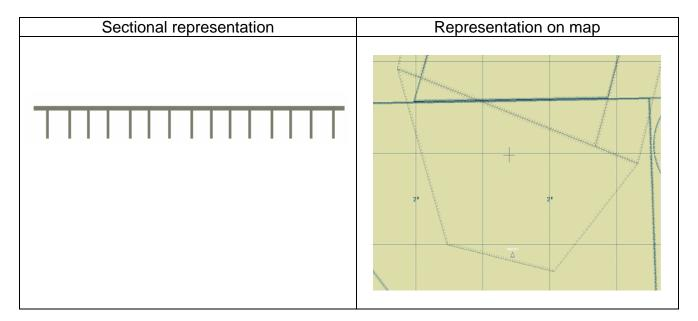


Military Terminal Area (MTMA)



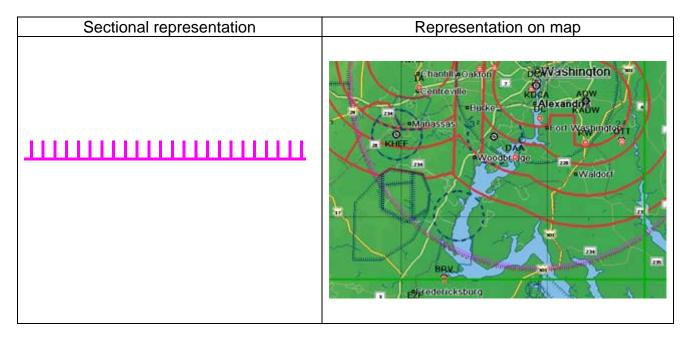


Military Air Traffic Zone (MATZ)



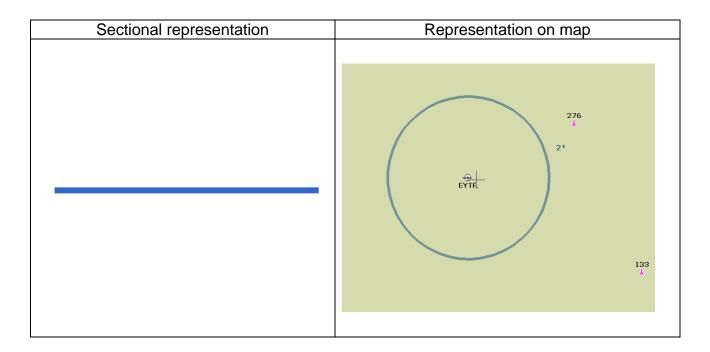


Special Air Traffic Rule (SATR)





ATZ, TIA and TIZ





General Airspaces depiction legenda

